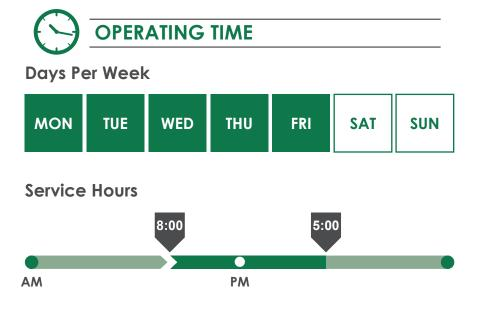
# **TROUP TRANSIT**



### SERVICE CHARACTERISTICS

Service Area:	Troup County
Service Area Size (sqmi):	446
Service Type:	Demand Response
Advance Notice Needed:	1 business day





#### For More Information:



Š

www.troupcountyga.org/Services/Transit

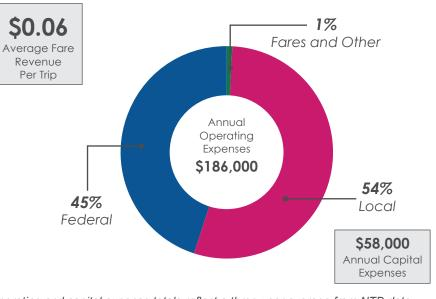
\* All data is from 2017 unless otherwise noted



## Service Area Population

	Service Area	Statewide
Population:	69,433	10,201,653
Population Density (per sqmi):	155.68	171.7
Median Household Income:	\$43,597	\$52,977
Median Age:	36.2	36.4
Minority:	41.0%	40.6%
Low Income:	21.3%	16.9%
Zero Car Households:	10.6%	6.7%
Household Smartphone Access:	67.1%	72.6%

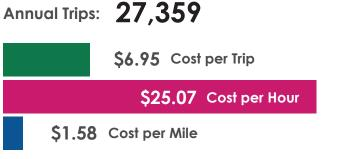
## **§** Funding



\* Operating and capital expense totals reflect a three-year average from NTD data (2015-2017) and may include funding from FTA, USDOT, and other federal sources.

**Annual Figures:** 







Georgia Department

of Transportation

Revenue Vehicle Miles:	120,711
Peak Vehicle Count:	7
Trips Per Capita:	0.39
Revenue Hours	7,586
Hours Per Capita:	0.11
Standard Fare:	\$2.00
Fare Type:	Flat Fare

\* All data is from 2017 unless otherwise noted