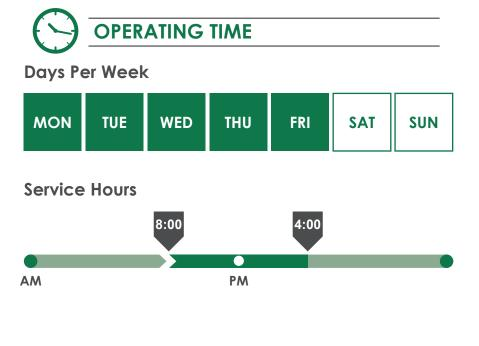
TOWNS COUNTY TRANSIT



SERVICE CHARACTERISTICS

Service Area:	Towns County
Service Area Size (sqmi):	172
Service Type:	Demand Response
Advance Notice Needed:	1 business day



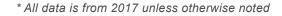


For More Information:



Š

www.townscountyga.org/transit.html





Service Area Population

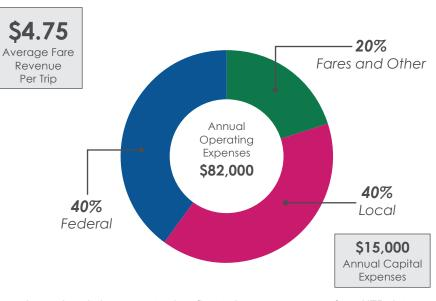
	Service Area	Statewide
Population:	11,173	10,201,653
Population Density (per sqmi):	64.96	171.7
Median Household Income:	\$41,182	\$52,977
Median Age:	53.3	36.4
Minority:	4.3%	40.6%
Low Income:	1 4.7 %	16.9%
Zero Car Households:	3.9%	6.7%
Household Smartphone Access:	54.3%	72.6%

§ Funding

Georgia

Department

of Transportation



* Operating and capital expense totals reflect a three-year average from NTD data (2015-2017) and may include funding from FTA, USDOT, and other federal sources.



Annual Trips: 3,904 \$23.74 Cost per Trip \$24.81 Cost per Hour \$1.80 Cost per Mile

Œ



Revenue Vehicle Miles:	51,443
Peak Vehicle Count:	3
Trips Per Capita:	0.35
Revenue Hours	3,736
Hours Per Capita:	0.33
Standard Fare:	\$2.00
Fare Type:	Distance Based

