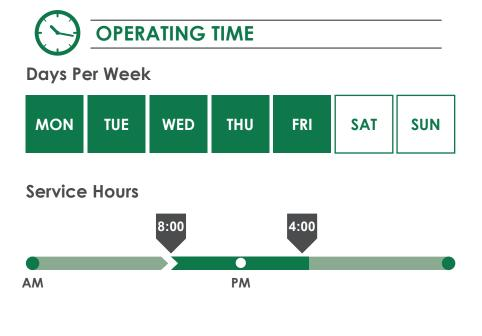
## HART TRANSIT



## SERVICE CHARACTERISTICS

Service Area:	Hart County
Service Area Size (sqmi):	257
Service Type:	Demand Response
Advance Notice Needed:	1 business day





## For More Information:



Ó

www.hartcountyga.gov/publictransit.html

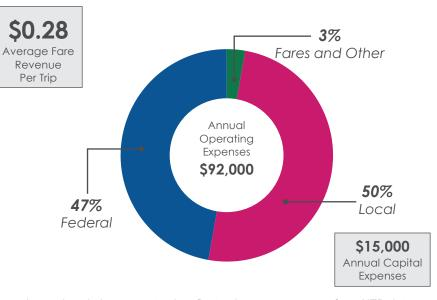
\* All data is from 2017 unless otherwise noted



## Service Area Population

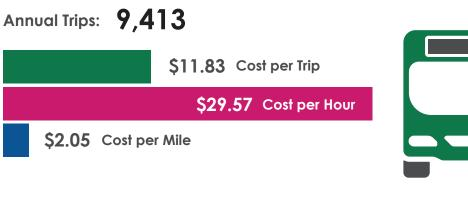
	Service Area	Statewide
Population:	25,535	10,201,653
Population Density (per sqmi):	99.36	171.7
Median Household Income:	\$41,216	\$52,977
Median Age:	43.0	36.4
Minority:	<b>23</b> .1%	40.6%
Low Income:	18.8%	16.9%
Zero Car Households:	5.0%	6.7%
Household Smartphone Access:	56.2%	72.6%

**§** Funding



\* Operating and capital expense totals reflect a three-year average from NTD data (2015-2017) and may include funding from FTA, USDOT, and other federal sources.







Revenue Vehicle Miles:	54,411
Peak Vehicle Count:	3
Trips Per Capita:	0.37
Revenue Hours	3,765
Hours Per Capita:	0.15
Standard Fare:	\$2.00
Fare Type:	<b>Destination Based</b>

GDST Georgia Department of Transportation

\* All data is from 2017 unless otherwise noted