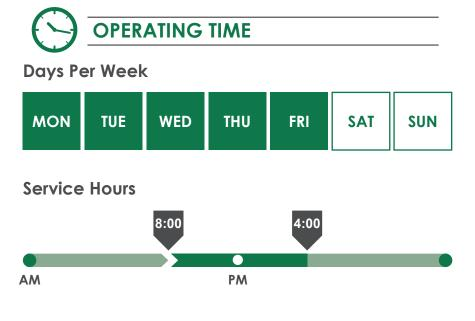
BANKS COUNTY TRANSIT

R

SERVICE CHARACTERISTICS

Service Area:	Banks County
Service Area Size (sqmi):	234
Service Type:	Demand Response
Advance Notice Needed:	1 business day



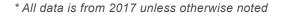


For More Information:



Ó

www.co.banks.ga.us/dept-transportation.html

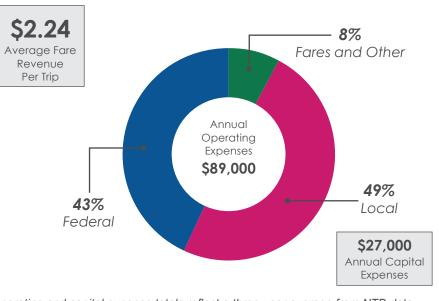




Service Area Population

	Service Area	Statewide
Population:	18,363	10,201,653
Population Density (per sqmi):	78.47	171.7
Median Household Income:	\$42,182	\$52,977
Median Age:	40.3	36.4
Minority:	6.9%	40.6%
Low Income:	14.3%	16.9%
Zero Car Households:	4.7%	6.7%
Household Smartphone Access:	57.6%	72.6%

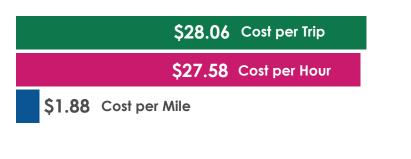
§ Funding



* Operating and capital expense totals reflect a three-year average from NTD data (2015-2017) and may include funding from FTA, USDOT, and other federal sources.



Annual Trips: 3,499





Georgia Department

of Transportation

Œ

Annual Figures:
Povonuo Vohiclo Mila

Revenue Vehicle Miles:	52,125
Peak Vehicle Count:	2
Trips Per Capita:	0.19
Revenue Hours	3,560
Hours Per Capita:	0.19
Standard Fare:	\$3.00
Fare Type:	Destination Based

* All data is from 2017 unless otherwise noted