ALBANY TRANSIT



SERVICE CHARACTERISTICS

Service Area: City of Albany

Service Area Size (sqmi): 17

Service Type: 12 Fixed Routes, Paratransit

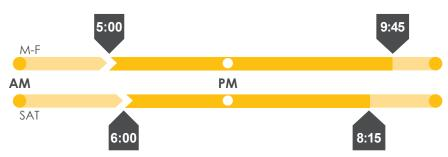


OPERATING TIME

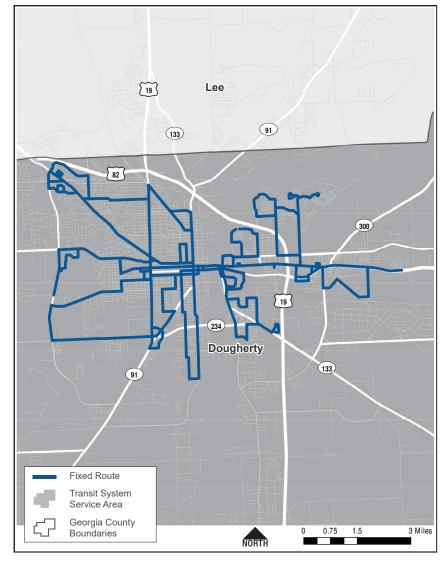
Days Per Week

МОИ	TUE	WED	THU	FRI	SAT	SUN
-----	-----	-----	-----	-----	-----	-----

Service Hours



^{*} All data is from 2017 unless otherwise noted



For More Information:



(229) 446-2700



www.albanyga.gov/about-us/city-departments/albany-transitsystem

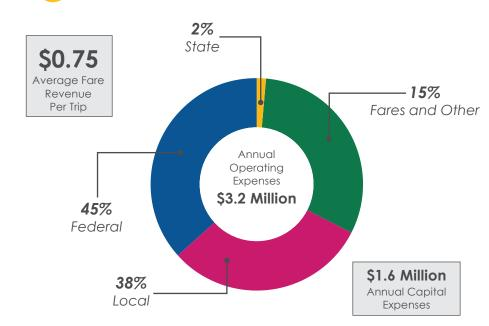




Service Area Population

	Service Area	Statewide
Population:	75,616	10,201,653
Population Density (per sqmi):	4,448.00	171.7
Median Household Income:	\$31,843	\$52,977
Median Age:	33.6	36.4
Minority:	76.5%	40.6%
Low Income:	33.2%	16.9%
Zero Car Households:	15.5%	6.7%
Household Smartphone Access:	63.4%	72.6%





^{*} Operating and capital expense totals reflect a three-year average from NTD data (2015-2017) and may include funding from FTA, USDOT, and other federal sources.



OPERATIONS / RIDERSHIP

Annual Trips: **655**,**726**





Annual Figures:

Revenue Vehicle Miles:	688,724
Peak Vehicle Count:	14
Trips Per Capita:	8.67
Revenue Hours	42,254
Hours Per Capita:	0.56
Standard Fare:	\$1.70

^{*} All data is from 2017 unless otherwise noted



SOUTHWEST GEORGIA REGIONAL TRANSIT



SERVICE CHARACTERISTICS

Baker, Colquitt, Decatur, Dougherty, Early, Grady,

Lee, Miller, Mitchell,

and Seminole Counties;

Cities of Arlington, Dawson, and Sylvester

Service Area Size (sqmi): 4,253

Service Type: Demand Response

Advance Notice Needed: 1 business day



OPERATING TIME

Service Area:

Days Per Week

MON	TUE	WED	THU	FRI	SAT	SUN
-----	-----	-----	-----	-----	-----	-----

Service Hours



^{*} All data is from 2017 unless otherwise noted





For More Information:

	Baker, Mitchell Counties	(229) 336-1600
6	City of Arlington; Early, Miller Counties	(229) 724-7433 (RIDE)
	Colquitt County	(229) 985-1666
	Decatur, Seminole Counties	(229) 246-6758
	Dougherty, Lee Counties; Cities of Dawson and Sylvester	(229) 446-7433 (RIDE)
	Grady County	(229) 377-6797



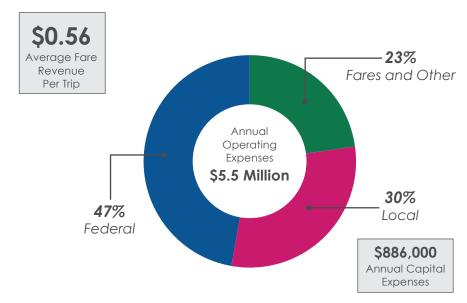
www.swgrc.org/regional-transit/



Service Area Population

	Service Area	Statewide
Population:	205,550	10,201,653
Population Density (per sqmi):	48.33	171.7
Median Household Income:	\$39,189	\$52,977
Median Age:	37.8	36.4
Minority:	41.7%	40.6%
Low Income:	23.6%	16.9%
Zero Car Households:	8.5%	6.7%
Household Smartphone Access:	57.4%	72.6%

Funding



^{*} Operating and capital expense totals reflect a three-year average from NTD data (2015-2017) and may include funding from FTA, USDOT, and other federal sources.



OPERATIONS / RIDERSHIP

Annual Trips: 267,804

\$20.49 Cost per Trip \$25.98 Cost per Hour \$1.80 Cost per Mile



Annual Figures:

Revenue Vehicle Miles:	3,049,762
Peak Vehicle Count:	79
Trips Per Capita:	1.30
Revenue Hours	211,137
Hours Per Capita:	1.03
Standard Fare:	\$3.00
Fare Type:	Distance Based

^{*} All data is from 2017 unless otherwise noted