METROPOLITAN ATLANTA RAPID TRANSIT AUTHORITY (MARTA)



SERVICE CHARACTERISTICS

Service Area: Fulton, Clayton, and DeKalb County

Service Area Size (sqmi): 936

110 Fixed Routes,

4 Heavy Rail Lines, 1
Streetcar Line, and

Paratransit



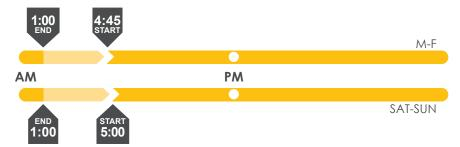
OPERATING TIME

Service Type:

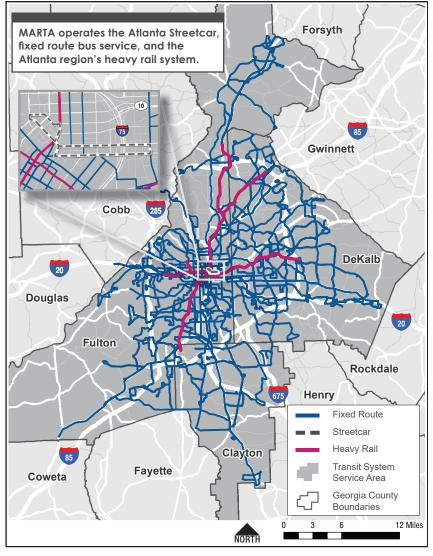
Days Per Week

MON	TUE	WED	THU	FRI	SAT	SUN
-----	-----	-----	-----	-----	-----	-----

Service Hours



^{*} All data is from 2017 unless otherwise noted



For More Information:



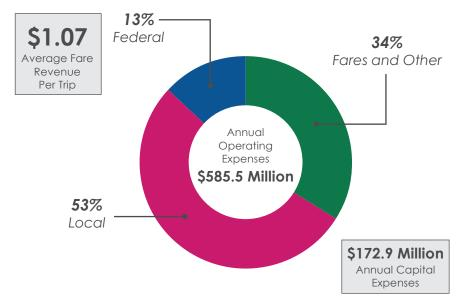




Service Area Population

	Service Area	Statewide
Population:	1,967,468	10,201,653
Population Density (per sqmi):	2,102.00	171.7
Median Household Income:	\$57,009	\$52,977
Median Age:	34.9	36.4
Minority:	62.3%	40.6%
Low Income:	17.4%	16.9%
Zero Car Households:	9.9%	6.7%
Household Smartphone Access:	78.1%	72.6%





^{*} Operating and capital expense totals reflect a three-year average from NTD data (2015-2017) and may include funding from FTA, USDOT, and other federal sources.



OPERATIONS / RIDERSHIP

Annual Trips: 126,428,706

\$3.42 Cost per Trip
\$127.55 Cost per Hour
\$7.75 Cost per Mile



Annual Figures:

Revenue Vehicle Miles:	55,825,339
Peak Vehicle Count:	845
Trips Per Capita:	64.26
Revenue Hours	3,393,808
Hours Per Capita:	1.72
Standard Fare:	\$2.50

^{*} All data is from 2017 unless otherwise noted



SRTA XPRESS



SERVICE CHARACTERISTICS

Cherokee, Clayton,

Cobb, DeKalb,

Douglas, Forsyth,

Fulton, Gwinnett,

Henry, Paulding,

Rockdale Counties

Service Area Size (sqmi): 498

Service Type:

Service Area:

26 Express Routes,

Vanpool



OPERATING TIME

Days Per Week



Service Hours



For More Information:



(844) XPRSSGA



www.xpressga.com/



Forsyth Cherokee 75 Cobb Gwinnett Paulding DeKalb 20 **Douglas Fulton** 675 Rockdale Clayton Henry Coweta Express Route Transit System Service Area Georgia County

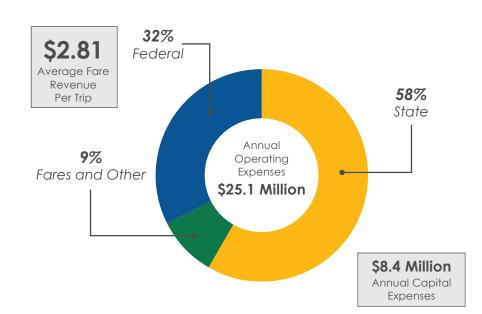
^{*} All data is from 2017 unless otherwise noted



Service Area Population

	Service Area	Statewide
Population:	1,354,871	10,201,653
Population Density (per sqmi):	2,720.62	171.7
Median Household Income:	\$64,181	\$52,977
Median Age:	35.7	36.4
Minority:	48.9%	40.6%
Low Income:	13.7%	16.9%
Zero Car Households:	6.2%	6.7%
Household Smartphone Access:	80.3%	72.6%





^{*} Operating and capital expense totals reflect a three-year average from NTD data (2015-2017) and may include funding from FTA, USDOT, and other federal sources.



OPERATIONS / RIDERSHIP

Annual Trips: 1,626,252





Annual Figures:

Revenue Vehicle Miles:	2,498,086	
Peak Vehicle Count:	125	
Trips Per Capita:	1.20	
Revenue Hours	110,328	
Hours Per Capita:	0.08	
Standard Fare:	\$3.00	

^{*} All data is from 2017 unless otherwise noted

